ANCIENT MAYA MARKETS AND THE ECONOMIC INTEGRATION OF CARACOL, BELIZE

Diane Z. Chase and Arlen F. Chase

Department of Anthropology, University of Central Florida, 4000 Central Florida Boulevard, Orlando, FL 32816

Abstract

Modeling Classic period social and economic systems of the ancient Maya has proven difficult for a number of reasons, including sampling, preservation, and interpretational biases. As more archaeological research has been undertaken, views about the Classic period Maya (A.D. 250–900) have become progressively more complex. Because neither Maya art nor hieroglyphic texts contain substantial information on ancient economic systems, some archaeologists have tended to deemphasize the impact of ancient economies in reconstructions of the Classic period Maya civilization. Archaeological research at Caracol, Belize, however, has recovered evidence of the road systems, marketplaces, and production areas that served as the backbone of the site's economic infrastructure. When combined with artifact distributions, these data demonstrate the existence of an economy based on surplus household production with distribution in elite-administered markets. The archaeological data from Caracol not only elucidate how marketplaces were embedded in the Maya landscape, but also how they were used to integrate the site.

Identifying and defining ancient Maya economic systems is a difficult task and an area of intense debate. Not only are there ongoing disagreements about the various economic paradigms that may be applied to the archaeological record-with formalists applying modern economic theory to all societies, substantivists instead posturing that modern economic theory only applies to contemporary capitalist societies, and Marxists infusing terminology into both of the other camps (Claessen and van de Velde 1991; Dalton 1975: 73-75)-but there are also disagreements over the complexity of Maya social and economic systems. For those who view Maya social structure as somewhat similar to "big man" societies in the South Pacific (see, for example, Clark and Blake 1994 [for the Preclassic period]; Rathje 2002; Webster 1998 [for the Classic period]), the economy was not very sophisticated, being largely driven by feasting and by the gifting of prestige items. But, for those who argue that the Maya had urban settlements with large population numbers integrated into single societies, a more complex system with multiple forms of economic exchange (McAnany 2010; Scarborough and Valdez 2009) and a marketbased economic system is posited (A. Chase 1998; A. Chase and D. Chase 2004; Dahlin et al. 2007; Masson and Freidel 2002). Following Feinman and Garraty (2010:171; see also Smith 2004), we see market exchange "as economic transactions where the forces of supply and demand are visible and where prices or exchange equivalencies exist," noting, as they do, that "market exchange, when present coexists with other modes of transfer and exchange." Markets are "institutions predicated on the principles of market exchange of alienable commodities" (Garraty 2010:6). Blanton (2013:23) presciently noted that "a new theoretical synthesis" is needed "to counter not only antimarket thinking but also the limitation inherent in traditional economic theory." We argue here that the

archaeological data from Caracol, Belize, can help to ground such a synthesis in the distant past.

To a large degree, opposition to the existence of markets and a market economy in the ancient Maya area has been predicated on an ideal model of self-sufficiency. Following this model, most families grew their own crops and produced their own basic household items; markets would not have been necessary because residential units were independent and self-sufficient. Under such a model, obsidian (Sidrys 1976), ground stone (Graham 1987), and salt (Andrews 1983; McKillop 2002) were not openly available to Maya populations at large; instead, long-distance exchange for such items formed the power base for the elite (Rathje 1971). It now seems more likely, however, that ancient Maya households and settlements were differentiated, interrelated, and complex. At the same time, general models for the interpretation of ancient economies throughout the Americas have also been called into question (Feinman and Garraty 2010; Garraty and Stark 2010). Among items that deserve review in light of this new work are assertions that pre-Columbian economies were based predominantly on feasting and redistribution. While this may have been possible for small settlements focused on a single elite family, these mechanisms likely were insufficient to support the needs of large and densely settled areas.

While it has sometimes been assumed that centralized elite control of production by attached specialists and elite control of distribution through a redistributive economy and feasting were necessary to support the Maya elite (Hendon 2003; LeCount 2001; Rice 2009), completely centralized economies were relatively rare in the ancient world (Stark and Garraty 2010:46–47). In the New World, only the Inca maintained a centralized command economy (Stark and Garraty 2010:46–47; Stanish 2010). Centralized redistribution has archaeologically documented material correlates that include permanent storage facilities for subsistence items (Blanton and Fargher 2010) and an uneven on-the-ground distribution of artifacts (Hirth 1998, 2010; Stark and Garraty 2010:51).

E-mail correspondence to: Diane.Chase@ucf.edu

In contrast to redistributed economies, market economies are characterized by a more homogeneous distribution of artifacts, although wealth differences (Smith 1987, 1999) may play a role and be visible in market exchange distributions (Hirth 2010; Stark and Garraty 2010:51–52). In particular, market exchange should be evident for items such as domestic pottery that are bulky, heavy, and/or difficult to transport and in need of frequent replacement. While commenting that many households may not have produced their own pottery, Stark and Garraty (2010:44) appropriately note that "it is unlikely that ancient states or imperial powers invested in regular household provisioning of quotidian items" (see also West 2002:184–185).

Recent research has suggested that greater complexity and a broader distribution of ancient market exchange systems existed in the past (Feinman and Nicholas 2010; Freidel and Reilly 2010; Hirth and Pillsbury 2013; Masson and Freidel 2012, 2013; Shaw 2012) and that an earlier anthropological emphasis on redistributive economies was seriously overstated (Garraty and Stark 2010). Both a reevaluation of archaeological evidence and a reconsideration of theoretical models have demonstrated that Polanyi's (see Polyani et al. 1957) conceptualization of a market economy was inappropriately narrow and restrictive (Blanton 2013; Feinman and Garraty 2010), purposefully emphasizing ideal and "moral" situations that did not exist (Blanton and Fargher 2010:207–209). Archaeological work that has taken place within the last quarter century in the Maya area supports these assertions—as does archaeologically collected data from Caracol.

MARKETS AND MARKET ECONOMY AT CARACOL, BELIZE

While physical marketplaces themselves are not universally considered to be essential elements of market economies (Abbott 2010), much archaeological effort in the Maya area has been expended in identifying market locations (Dahlin et al. 2007). Maya markets and market locations undoubtedly served various functions and were presumably the distribution points for a wide variety of material items. Current interpretations of Maya markets are not uniform. One view, based on research at Chunchucmil, a large and dense urban settlement in the northwestern lowlands that was probably incapable of producing its own subsistence needs (Dahlin 2009; Dahlin et al. 2005, 2007, 2010; Hutson et al. 2008), sees Maya markets much like some modern markets that contain a wide variety of food items, including staples. Another view sees Maya markets as the primary venues for administration and the exchange of both food and nonfood items, especially being a venue for exchanging household surplus crafts and for obtaining nonlocal goods (A. Chase 1998; A. Chase and D. Chase 2001a, 2004, 2007). Items being exchanged in any market likely varied, depending on local needs. These needs would have also been dependent on risk, such as crop shortages (Freidel and Shaw 2000).

It has been noted elsewhere in Mesoamerica that markets not only provide general populations with wide access to items, but also provide the elite with venues and opportunities for taxation or tribute; markets can also bestow prestige to the elite households who supervise market locations (Hirth 2010:238). The proposed content and function of markets has a bearing on the ability of researchers to securely identify them in the archaeological record. While some markets may have had formally constructed stalls (Carrasco et al. 2009; Dahlin et al. 2007, 2010; Jones 1996; May Hau et al. 1990), many presumably did not—and "periodic" markets would be difficult to identify securely, as they do not require permanent market stalls and such areas are likely to be cleaned in between uses (Hirth 1998:453). One has only to look at the contemporary transitory use of ancient sites like Chichen Itza for tourist transactions to see that even daily use of market space may leave little material evidence (Figure 1). Similarly, even ethnohistorically well-defined markets, such as those at Tenochtitlan, are difficult to identify with certainty in the archaeological record (Masson and Friedel 2013:209).

As has been noted by others (Garraty 2009; Feinman and Garraty 2010:181; Hirth 2009a, 2013), archaeological determination of the existence of a market economy is best made by using multiple lines and scales of evidence. Hirth (1998:453-454, 2009a:89-90) defined three approaches to identifying ancient Mesoamerican markets: a "configuational approach attempts to identify the location of the marketplace and its associated activities" by analyzing the physical remains of market activities; a "distributional approach seeks to identify market activity from the predicted material outcomes of market exchange and the distribution of products that it creates," again by analyzing physical remains; and a "contextual approach relies on inferences drawn on indirect data such as the presence of large urban populations and full-time craft specialization believed to require marketplaces to exist." All three approaches-configurational, distributional, and contextual-can be applied to the site of Caracol. At Caracol, survey and excavation data related to artifact production and distribution, marketplace locations, and road systems used for communication and transportation infrastructure all provide useful evidence in the reconstruction of ancient economy. Using a configurational approach, market locations have been identified through the delineation of archaeological features embedded in the landscape-specifically open plazas associated with range or gallery structures located both in the site epicenter and at causeway termini. These features are found at appropriate marketing distances. Distributional analysis of artifact end-locations indicates a relatively even distribution of products in residential households, which is characteristic of market economies (Hirth 1998; Smith 1976); slight variations in comparable artifact types are also associated with distance from specific markets. A contextual approach focusing on population numbers and evidence for differential household craft production also supports the existence of a market economy.

MARKETS—A CONFIGURATIONAL APPROACH

The city of Caracol covered approximately 177 km² at its height during the Late Classic period (A.D. 550–900). The entire ancient landscape was modified through construction projects that created monumental architecture, thousands of residential groups, and hundreds of kilometers of agricultural terracing (A. Chase et al. 2011). The site is tied together by a radiating causeway system that would have presented a perfect infrastructure for a solar marketing system (A. Chase and D. Chase 1998, 2001a; Smith 1976). As shown below, however, this solar model does not meet Smith's (1976; see also West 2002:168) strict overview of elite market monopolies.

We have previously identified the most likely locations for marketplace distribution at Caracol (A. Chase 1998; A. Chase and D. Chase 2001a, 2004). These locales consist of large plazas with range or gallery buildings that are usually adjacent to monumental architecture and that occur at the junctions or termini of the site's road systems (Figure 2). There is, however, variation on how and



Figure I. Photograph of a modern Maya market at the ancient site of Chichen Itza, Mexico. Each day the vendors assemble their stands along the sides of plazas and causeways, dissembling their displays and removing their wares at day's end. This process likely occurred in conjunction with ancient Maya markets, as well.

where plazas were positioned within the landscape. Three freestanding plazas—Conchita, Ramonal, and Puchituk—all located approximately 3–3.5 km from the site epicenter, were embedded in the site settlement at the beginning of the Late Classic period. When preexisting centers were incorporated into the Caracol metropolis, the presumed market plazas were placed either next to extant monumental architecture or new plazas were constructed on the causeways in front of the extant public constructions. For Retiro, the

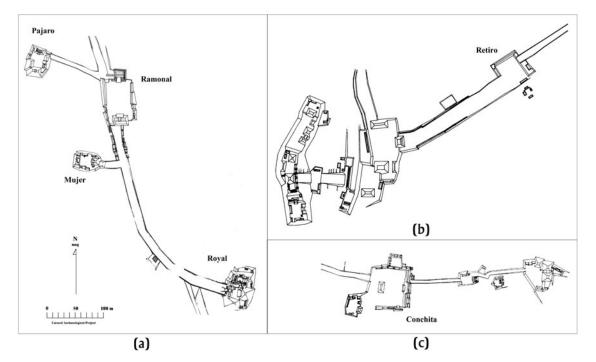


Figure 2. Plans of Caracol plazas that are believed to have functioned as markets: (a) Ramonal Plaza; (b) Retiro (market plaza to the east); (c) Conchita Plaza. The locale names are next to the spaces believed to have functioned as markets.

market plaza was set to the northeast of its large buildings, commanding the causeway to the Caracol epicenter and connected by an even wider causeway to the terminus's other plazas. At Ceiba, the market plaza was set adjacent to its largest architectural plaza, effectively bisecting the causeways to the Caracol epicenter to the east and to La Rejolla to the west. The market plaza at Cahal Pichik is to the north of that site's E Group and is integrated with the causeway that runs east to Hatzcap Ceel. At Hatzcap Ceel, the market plaza is immediately north of the Cahal Pichik causeway and west of that terminus's large reservoir. In most cases, low platforms supporting perishable range buildings lined the edges of these proposed market plazas.

Within the Caracol epicenter itself, three locations have been identified as possible markets (Figure 3). Interestingly, none of them are associated with the gallery or range structures found in the site's termini plazas. The first location is the area south of the Central Acropolis and east of Structure A13, where the current project camp is located. This locality contained multiple low constructions, and camp construction here yielded large numbers of manos and metates. The second area is located north of Reservoir C and east of Barrio, being bounded by the site epicenter's eastern wall. This area was devoid of visible structures, making it not only a suitable ancient market area, but also the location for the modern site visitor center and parking lot. A plaza area bounded by low structures is connected to the northwest corner of this area; it is reminiscent of a similar smaller plaza attached to the Conchita plaza. The third potential epicentral market location is the broad space south of Structure A5 and the

articulation point for the Machete-Conchita Causeway with the site epicenter.

There are also smaller structures and platforms that sometimes line the sides of causeways at their juncture with plazas; these features have been interpreted as small market stalls or "shops." Rows of these stalls are found in four places at Caracol: attached to the Ramonal Plaza on the causeway leading to the elite group known as Royal (Figure 2a); on the northeast side of Cahal Pichik on the causeway to Hatzcap Ceel; along the Machete Causeway where it articulates with the Caracol epicenter; and along the broad causeway between the western Retiro core and its eastern market plaza (Figure 2b).

Two Caracol termini plazas, those at Ramonal and Conchita, were archaeologically tested in 1988 and 1989. A third terminus plaza at Puchituk was archaeologically tested in 1994. The investigations into the plazas and the surrounding structures at these locales revealed a lack of either domestic or ritual remains; the archaeological data further suggested that these plazas and their associated buildings were initially constructed in the early part of the Late Classic period (and were presumably utilized throughout the Late Classic period). The Ramonal and Conchita plazas were tested for chemical signatures by Richard Terry and his students during the 2012 Caracol Archaeological Project field season; the plaza area adjacent to the "stalls" bordering the Machete Causeway where it enters the Caracol epicenter was also chemically tested. Geochemical analyses of soils from the two termini plazas demonstrated that the Conchita Plaza had two spatially distinct parts, a western one where organic remains had been located and

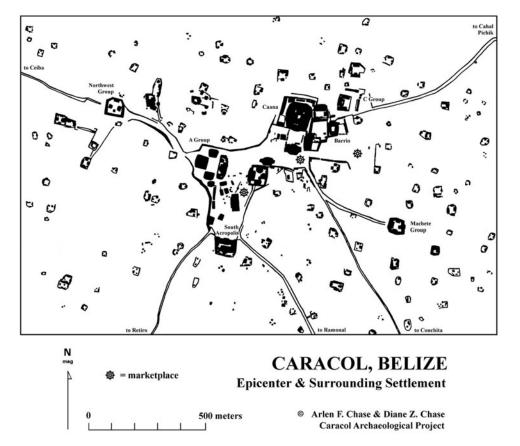


Figure 3. Caracol epicenter showing the locations of three potential markets in the site epicenter (labeled with the symbol 🕸).

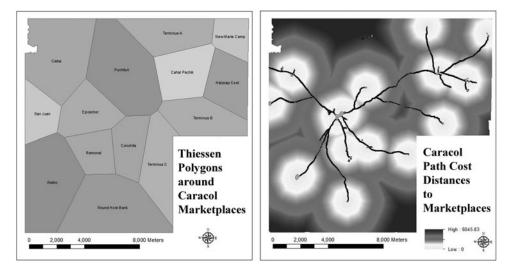


Figure 4. The site of Caracol showing the known extent of its causeway system and the projected 3 km service areas for each of its markets; these service areas overlap and completely envelop the site's urban core.

an eastern side where other activities took place; the Ramonal Plaza did not evince remnant organic remains in the soils of the plaza, but the stalls south of that plaza may have been associated with perishable food items (A. Chase et al. 2015; Horlacher and Terry 2013).

The causeway termini plazas that presumably functioned as markets at Caracol range in size from 2,800 to 4,620 m² and, thus, fall within the range of typical market sizes recorded in highland Mexico. In the Mixteca Alta, modern markets measure 2,700 m² at Ayutla and 3,440 m² at Nochixtlan (Beals 1973:123), and Pluckhahn (2009) identified 37 potential market plazas in the Postclassic landscape. A possible ancient marketplace at El Palmillo, Oaxaca, measures approximately 2,900 m² (Feinman and Nicholas 2010:95). In the Yucatan, the proposed Early Classic marketplace at Chunchucmil has been estimated at approximately 1,500 m² (Dahlin et al. 2007:369). Some 15 sites in the Maya lowlands have had marketplaces identified that range in size from 300 to 6,000 m² (Dahlin et al. 2010:198).

While many Maya researchers have recognized single central marketplaces associated with a given site (see Dahlin et al. 2010: 220), we suggest that some populous Maya cities had multiple marketplaces. At Caracol, the proposed intrasite market areas ringed the site center and were placed so that no more than 5.3 km existed between these various locations (Figure 4). The shortest distance between these market areas was 1.6 km. This data suggests that each of these markets would have had a service area radius that ranged between 1.6 and 5.3 km. Service areas from regional markets in the Mexican highlands have been suggested as ranging from 4 to 8 km (Blanton 1996:59) or from 8 to 12 km (Minc 2006:99). While the functional service areas at Caracol show closer proximity than exists for other recorded regional markets, this spacing would have been within an hour's walk to a market.

Caracol's intrasite markets were convenient for its population and lessened the need for mobility to distant markets. We believe that the markets were periodic and conjoined with other activities, thus serving to reinforce the elite while also provisioning the populace. Based on the proximity and connectivity of elite groups to the causeway terminus with their own *sacbes*, these large plazas may have originally been controlled by Caracol's leading families. The epicenter's several market areas likely varied in their content and function from those located in the causeway termini plazas. The plethora of manos and metates recovered east of Structure A13 could have been used in the production of food, suggesting that this area may have provided prepared foodstuffs in addition to craft and household items. In contrast to causeway terminus plaza markets, the epicentral market areas are also adjacent to ballcourts and other public access ritual spaces. Thus, only in the epicenter were broader ritual spaces substantially and purposefully conjoined with economic activities, reinforcing centralized elite power. Outlying market locations differed; preexisting centers that had been incorporated into the Caracol metropolis had market spaces adjacent to older ritual plazas; newly constructed markets embedded in the landscape in the early part of the Late Classic period (D. Chase and A. Chase 2004) were separated from ritual plazas (Figure 2b). The physical placement of these Late Classic markets suggests that, except for the Caracol epicenter, economic activity may have taken place in distinct areas; although potentially relatively close to site-wide ritual activity, the separation of the two functions is noticeable-potentially suggesting the increased importance of market activity over time.

MARKETS—A CONTEXTUAL APPROACH

Investigations at Caracol have been undertaken in some 128 residential plazuela groups outside of the epicenter; 118 of these have seen some excavation. These investigations range from cleaning up after looters to single test pits to horizontal clearing and vertical penetration of multiple structures in the same residential group. For the purposes of this paper, discussions are focused on the Late Classic period occupation for which we have the largest archaeological sample; virtually all households were occupied at this time. Households were differentiated with regard to evidence for production (Figure 5) and formed the backbone of the Caracol economy, consistent with other situations in ancient Mesoamerica (see Kowalewski 2012).

Caracol's population is conservatively estimated to have been more than 100,000 people at A.D. 650, which translates into a density of approximately 563 people per km^2 —roughly the

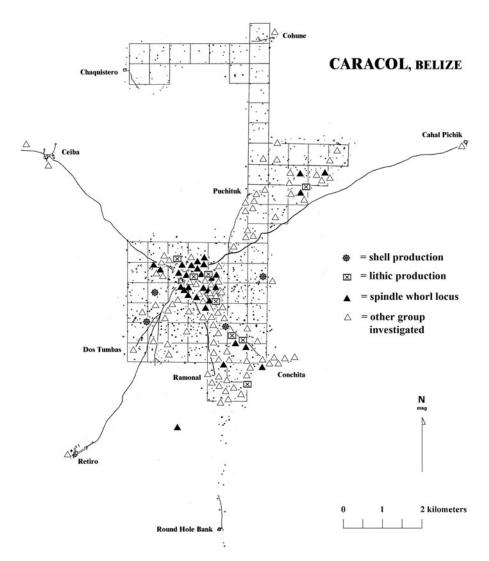


Figure 5. Plan of Caracol showing distribution of known residential groups associated with the production of shell, lithics, and textile spinning based on artifactual materials.

population density of contemporary suburban areas like central Florida (D. Chase et al. 2011:65–66) and substantially greater than the density of 150 people per km² projected for Aztec period Morelos where commercial exchange and marketplaces are thought to have been the norm (Smith 2010:164). Caracol's population size and density alone provide contextual information in support of the existence of multiple marketplaces at the site, following the tenets of regional analysis (Smith 1976). And differentiated production also provides support for the existence of markets.

While nearly all household excavations yielded chert debitage and broken obsidian blades, the quantity and kinds of lithics present vary among groups. Of 118 groups tested with at least one $1.5-\times-1.5$ m excavation in a plaza, only three did not yield any obsidian; obsidian was even recovered in three terrace excavations and in one vacant terrain excavation some 7 km distant from the Caracol epicenter. Three operations (two in the epicenter) had a total of 12,455 obsidan artifacts out of the 19,123 pieces of obsidian recovered from the entire site as of 2014. Chert was recovered from every excavated context at Caracol, with at least 80,000 pieces recovered as of 2014. Household chert production is indicated by the large number of groups that contain distinctive lithic waste in the form of broken tools and hundreds of flakes (Pope 1994); other residential groups contain substantially fewer lithic remains, probably indicative of alternative production foci for items other than chert in these households. In some, but not all cases, the lithic artifacts being produced may be deduced from the remaining production debris. At least eight chert production locales manufactured a surplus of tools beyond those needed for individual household use. In one of these groups, over 8,000 pieces of chert were recovered from a single, shallow test pit. Seven additional surplus chert production areas can be identified because of the sizeable concentrations of lithic debris placed to the rear of a building or redeposited as fill within a building (Martindale 2008). Moholy-Nagy (1997) has commented on similar redeposition patterns from Tikal. Chert drills are widely distributed at the site and were presumably used in the manufacture of other items created for market exchange; large numbers of chert drills have been recovered from at least three dozen households.

Other households produced different materials. Archaeological preservation of bone at Caracol is problematic, but excavation indicates that bone was worked in five epicentral groups and five nonepicentral groups (Teeter and Chase 2004:168). In select cases, bone awls and needles provide more specific clues as to tasks that were undertaken (A. Chase et al. 2008). Three of Caracol's residential groups provide evidence of the extensive working of conch shell, as indicated by hundreds of pieces of shell debris, broken shell artifacts, and slate drills that were used to work the shell (Cobos 1994). Another household provided evidence of *spondylus* shell production. While not associated with evidence for the production of these items, yet another residential group at Caracol provided concentrated amounts of broken and redeposited ceramic incensario pieces—in numbers not seen in any other excavations—suggesting a potential ritual occupation for that group's inhabitants or a role in marketing these items.

Other artifacts indicating differences in household production are spindle whorls (A. Chase et al. 2008). Some 69 limestone spindle whorls have been found in 26 different, nonepicentral household groups (out of 134 archaeologically investigated), suggesting that minimally one out of every five households spun cloth. Some other kinds of production that surely took place are currently difficult to identify. Objects of wood were also likely produced in many households—and a wide variety of other perishable items must have been manufactured. As in residential groups throughout the site, the inhabitants of Caracol's palaces also engaged in specialized production (A. Chase and D. Chase 2001b). Some textiles were produced in palaces based on spindle whorl distribution, and olive shells and bone items were also worked in at least one of Caracol's palaces.

Evidence does not support the production of artifacts by attached specialists living and/or working in areas adjacent to or conjoined with elite households (see Inomata 2001). We made a concentrated effort to investigate the majority of Caracol's epicentral buildings and residential groups that were in the vicinity of its palaces, looking specifically for attached specialists, but evidence did not support their existence. Instead, it appears that each household produced items beyond what was required for their own consumption. Whether this surplus production took place predominately on a full-time or part-time basis has yet to be determined. Investigations in one part of the site, however, suggest that at least some of Caracol's surplus household production was fulltime. Located in a walled area adjacent to the epicenter were individuals who were not situated in an area of farmable land and may have been engaged in specific labor projects in the epicenter; at least some surplus craft production of lithics also occurred in this area. Stable isotope analysis of human bones from this zone shows a diet that was relatively low in maize consumption, consistent with the individuals not having access to farm land. Thus, at least some individuals living within the epicenter likely worked full-time on their trades and did not grow their own food (A. Chase et al. 2001).

Thus, the recovered archaeological data argue for household rather than elite-controlled—production at Caracol, in line with economies elsewhere in Mesoamerica (Feinman and Nichols 2010; Kowalewski 2012; Masson and Freidel 2013). No evidence was found that suggests that craft production of certain items, like obsidian, was being practiced in the market plazas, as is argued for Xochicalco (Hirth 2009b:99–100). For Caracol, it appears that most residential households focused on producing surplus craft items for wider exchange and that these items varied from household to household (A. Chase and D. Chase 1994). The surplus production of foodstuffs and specialty plants (such as thatch, condiments, and medicinal plants) may have also been a household focus. But, all archaeological indications are that production took place in the household for exchange at the market.

MARKETS—A DISTRIBUTIONAL APPROACH

In contrast to archaeological evidence for differentiated surplus household production, excavations show a far more homogeneous final distribution of most finished artifacts. This distribution in and of itself likely indicates the existence of a market economy (as opposed to centralized redistribution), following Hirth (1998, 2010). Thus, while much of the exchange taking place in the markets was based in surplus household production, the wide distribution of items like obsidian throughout Caracol's households indicates that at least certain long-distance trade items were available to the populace through market exchange. Household and funerary ceramics, the most frequently replacedand often among the most difficult artifacts to obtain and transport-are also evenly distributed with nearly all households having access to key types and forms that were traded into the site from outside its boundaries (for example, Belize Red; see A. Chase and D. Chase 2012). Fine-tuned analysis of ceramics suggests, however, slight intra-site variations in available artifact distributions consistent with slight differences in market inventories as will be described below. A similar situation in the availability of ceramics to various households and the projected use of markets for their distribution is noted for Tikal (Culbert 2003:67; Fry 2003:159).

Based on the presumed agricultural self-sufficiency of most of Caracol's residential groups due to their proximity to extensive agricultural terracing (Murtha 2009), it is not likely that the terminus markets functioned only in terms of staple subsistence items; rather, specialized goods should have been available in these spaces along with limited or specialized foodstuffs. Bulk subsistence items, however, may have been available for laborers living in proximity to the epicenter who did not grow their own crops (as noted above). Such an interpretation is supported by the presence of food processing implements in epicentral plazas. The epicentral elite also likely did not produce their own food. White and Schwarz (1989) noted that the ancient Maya diet consisted of approximately 50% maize in the Classic period; at Caracol, the elite had access to more maize in their diet than the rest of the population (A. Chase et al. 2001), presumably obtaining their maize either from estates located some distance from the epicenter or through a system of tribute or taxation of surplus bulk food items.

While convenient, well-spaced market locations would be conducive to an even distribution of artifacts, the precise inventory for Caracol's markets surely varied based on distance and market supply. While obsidian and chert are fairly ubiquitous and occur in almost all excavations, ceramic distributions show more variation. Similar ritual vessels, like face caches (D. Chase and A. Chase 1998, 2010), are found throughout the site (D. Chase and A. Chase 2001:44), although with some stylistic variability. Peten-style Late Classic bowls are most common in the western portion of the site, which is closest to their point of origin. A particular kind of brown-slipped nubbin-footed plate is found only in the southeastern part of Caracol, again suggesting a different origin and/or distribution point. Intriguingly, contemporaneous Belize Red forms also vary in their distributions across the site; while sometimes co-occurring, oven-footed plates generally are

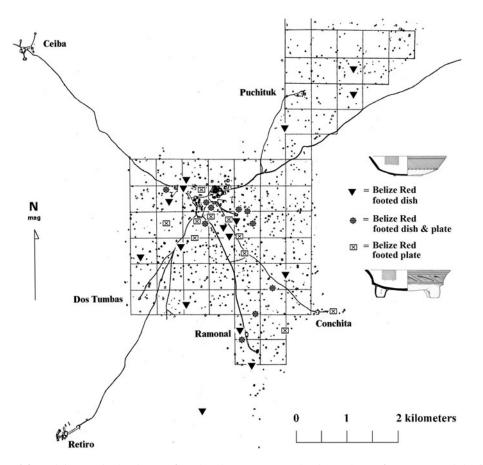


Figure 6. Plan of Caracol showing the distribution of residential groups associated with two classes of contemporary Belize Red plates, possibly illustrating the availability of different ceramic forms at some of the market areas.

found in the central and southeastern parts of the site whereas slabfooted dishes are common throughout the site (Figure 6). Similar spatial variation exists in the distribution of decorated cylinders. The fact that polychrome cylinders are widely dispersed among residential groups—and occur in the fill of some of these groups strongly suggests that they were available in Caracol's markets, rather than resulting solely from "prestige gifting." Thus, while the general artifactual types are fairly homogeneously distributed, local market differences appear to be reflected in the assemblages of the site's residential groups.

MARKETS-MACROECONOMIC SCALE

Although microeconomic scale is useful for identifying artifact distributions associated with markets (Hirth 1998, after Smith 1976), it is also informative to look at the macroeconomic situation for Caracol. Feinman and Garraty (2010:179–180) have noted that the macroeconomic scale "emphasizes the broader, institutional requirements for market development" in that the "the macroeconomic scale of institutions ... define the social conditions and 'rules of the game." In a scalar ordering, one moves from household to extra-household organization to institutional constraints to regional scale organization to the external context of commercial interaction. All of these various scales help to frame the existence, development, and articulation of markets and market systems. Thus, it is useful to consider how the economic system of Caracol articulates with a broader regional arena.

Caracol is situated in the western foothills of the Maya Mountains. Its geographical positioning meant that the center could manage the flow of metamorphic and other resources (Graham 1987) out of the Maya Mountains into the Peten, thus impacting trade throughout central Belize and the southeast Peten. In fact, the site appears to have been strategically positioned relative to trade corridors connecting the Caribbean Sea on both sides of the Maya Mountains to the Usumacinta River and, indirectly, to the Guatemalan highlands (A. Chase and D. Chase 2012). These southern water and land trade routes (Laporte et al. 2008) competed with a more northern, water-based, east-west trade route that was presumably controlled by Tikal (Jones 1979).

Archaeological data indicate that Caracol was a major player in long-distance trade early in its history. It was precocious in its use of ritual and in obtaining objects from the Pacific seaboard during the Late Preclassic period (D. Chase and A. Chase 1998). The site also appears to have had direct connections with central Mexico well before any Teotihuacan individuals become mentioned in later hieroglyphic texts (A. Chase and D. Chase 2011). These long-standing external linkages and implied ties to other parts of Mesoamerica, in combination with successful interpolity warfare at the transition between Early Classic and Late Classic periods (D. Chase and A. Chase 2003), ultimately resulted in a more collaborative social situation at Caracol that was the catalyst for the development of the site's internal markets—in which the bulk of its inhabitants could share in the wealth that was generated by the economic system (A. Chase and D. Chase 2009).

CONCLUSION

In summary, archaeological investigations at Caracol, Belize, provide insight into a once-functioning Maya urban economy, one based on surplus household production of crafts and elite-administered market transactions. These data also showcase the substantial infrastructure-in terms of agricultural terracing, causeways, and marketplaces-that was necessary to fully support and integrate the population within a large Classic period Maya city. The archaeological data suggest that, although the term has fallen from favor, the "penny capitalism" described by Sol Tax (1953) for the Guatemalan highlands, in which various households produced an array of small products for sale or barter within a market system, appears to have firm roots within the Classic period cities of the southern Maya lowlands. As Feinman and Nicholas (2010) have pointed out for Oaxaca, such commercial household-based activities serviced significant regional market economies-like the one found at Caracol.

What we envision for Caracol is an economic system similar to that projected for Teotihuacan and described for the Aztecs (Feldman 1978). As at Teotihuacan, the majority of Caracol's inhabitants were either farmers or had family members who were

farmers. In contrast to Teotihuacan, however, the Caracol fields were in close proximity to households, facilitating surplus craft production in addition to farming. All or nearly all households participated in craft specialization. Some inhabitants, however, did not produce their own food. These included the elite, who had no fields near their housing and yet had the highest proportion of maize in their diets, and some workers, who lived immediately outside the monumental architecture in the epicenter and who ate maize, but in lower amounts than their neighbors living amid the fields. Thus, at least some surplus food was produced. Given the proximity of most households to agricultural fields, the market likely was not necessary for all household subsistence needs but did provide for items not produced within the unit, such as pottery, heavier ground stone items, foreign goods, and other specialty items. Surplus items produced in Caracol households-shell, cloth, perishable materials, and presumably some food-were also available in these venues.

Although the ancient economic systems of the ancient Maya are difficult to delineate in the archaeological record, researchers have been making significant progress through using multiple lines of evidence. The information that has been gathered relative to these economies indicates that they can no longer be considered as either simple or anomalous. Instead, with continuing progress in the careful collection of detailed landscape and archaeological data, it is now possible to comparatively view ancient Maya economies on the world stage.

RESUMEN

Elaborar modelos sobre los sistemas sociales y económicos de los antiguos mayas del período clásico ha demostrado que es una tarea difícil de realizar debido a varias razones, por ejemplo, el muestreo, la preservación y la interpretación sesgada de los datos. En la medida de que se han realizado más investigaciones arqueológicas, las visiones sobre el período clásico (250–900 d.C.) han llegado a ser progresivamente más complejas. Debido a que ni el arte maya ni los textos jeroglíficos contienen información substancial sobre los sistemas económicos de la antigüedad, algunos arqueólogos han tendido a no destacar el impacto de las antiguas economías en la reconstrucción de la civilización maya del período

clásico. Sin embargo, investigaciones arqueológicas en Caracol, Belice, han recobrado evidencia del sistema de caminos, lugares de mercado y áreas de producción que sirvieron como el pilar de la infraestructura económica del sitio. Cuando se combina con la distribución espacial de artefactos, estos datos demuestran la existencia de una economía de mercado con producción de las unidades domésticas y la distribución administrada por la élite del sitio. Los datos arqueológicos de Caracol no solamente demuestran cómo los lugares de mercado formaron parte del paisaje maya sino también cómo se utilizaron para integrar el asentamiento.

ACKNOWLEDGMENTS

Earlier versions of parts of this paper were delivered at the 73rd, 76th, and 77th annual meetings of the Society for American Archaeology: in 2008 in Vancouver, Canada; in 2011 in Sacramento, California; and in 2012 in Memphis, Tennessee. It has been substantially strengthened thanks to the comments of three anonymous reviewers. The paper owes a debt of gratitude to extensive discussions about the archaeological identifications of markets in the Maya area with the late Bruce Dahlin. Lucas Martindale Johnson tabulated the lithic data on chert and obsidian from the Caracol Archaeological Project lot cards and is in the process of analyzing the recovered obsidian. We also thank Rafael Cobos for translating the abstract into Spanish. The Caracol Archaeological Project works in conjunction with the Belize

REFERENCES

Abbott, David R.

2010 The Rise and Demise of Marketplace Exchange among the Prehistoric Hohokam of Arizona. In Archaeological Approaches to

Institute of Archaeology, which provides permitting for investigations. The archaeological research reported on here was funded by the Ahau Foundation; the Alphawood Foundation; the Dart Foundation; the Foundation for the Advancement of Mesoamerican Studies, Inc.; the Geraldine and Emory Ford Foundation; the Government of Belize; the Harry Frank Guggenheim Foundation; the National Aeronautics and Space Agency and the UCF-UF Space Research Initiative (grant NNX08AM11G); the National Science Foundation (grants BNS-8619996, SBR-9311773, and SBR 97-08637); the Stans Foundation; the University of Central Florida; and private donations.

Market Exchange in Ancient Societies, edited by Christopher P. Garraty and Barbara L. Stark, pp. 61–83. University of Colorado Press, Boulder.

Andrews, Anthony P.

1983 Maya Salt Production and Trade. University of Arizona Press, Tucson.

Beals, Ralph L.

1973 *Ethnology of the Western Mixe*. Reprinted. Cooper Square Publishers, New York.

Blanton, Richard E.

- 1996 The Basin of Mexico Market System and the Growth of Empire. In *Aztec Imperial Strategies*, edited by Frances Berdan, Richard Blanton, Elizabeth Boone, Mary Hodge, Michael Smith, and Emily Umberger, pp. 47–84. Dumbarton Oaks, Washington, DC.
- 2013 Cooperation and the Moral Economy of the Marketplace. In *Merchants, Markets, and Exchange in the Pre-Columbian World*, edited by Kenneth G. Hirth and Joanne Pillsbury, pp. 23–48. Dumbarton Oaks, Washington, DC.

Blanton, Richard E., and Lane Fargher

- 2010 Evaluating Causal Factors in Market Development in Premodern States: A Comparative Study with Some Critical Comments on the History of Ideas about Markets. In Archaeological Approaches to Market Exchange in Ancient Societies, edited by Christopher P. Garraty and Barbara L. Stark, pp. 207–226. University of Colorado Press, Boulder.
- Carrasco Vargas, Ramón, Verónica A. Vázquez López, and Simon Martin 2009 Daily Life of the Ancient Maya recorded on Murals at Calakmul, Mexico. PNAS 106:19245–19249.
- Chase, Arlen F.
 - 1998 Planeación cívica e integración de sitio en Caracol, Belice: Definiendo una economía administrada del periodo clásico Maya. *Los Investigadores de la Cultura Maya* 6(1):26–44
- Chase, Arlen F., and Diane Z. Chase
- 1994 Details in the Archaeology of Caracol, Belize: An Introduction. In *Studies in the Archaeology of Caracol, Belize*, edited by Diane Chase and Arlen Chase, pp. 1–11. Monograph No. 7. Pre-Columbian Art Research Institute, San Francisco.
- 1998 Scale and Intensity in Classic Period Maya Agriculture: Terracing and Settlement at the "Garden City" of Caracol, Belize. *Culture and Agriculture* 20(2):60–77.
- 2001a Ancient Maya Causeways and Site Organization at Caracol, Belize. Ancient Mesoamerica 12:273–281.
- 2001b The Royal Court of Caracol, Belize: Its Palaces and People. In *Royal Courts of the Ancient Maya. Vol. 2: Data and Case Studies*, edited by Takeshi Inomata and Stephen D. Houston, pp. 102–137, Westview Press, Boulder, CO.
- 2004 Exploring Ancient Economic Relationships at Caracol, Belize. *Research Reports in Belizean Archaeology* 1:115–127.
- 2007 Ancient Maya Urban Development: Insights from the Archaeology of Caracol, Belize. *Journal of Belizean Studies* 29(2):60–71.
- 2009 Symbolic Egalitarianism and Homogenized Distributions in the Archaeological Record at Caracol, Belize: Method, Theory, and Complexity. *Research Reports in Belizean Archaeology* 6:15–24.
- 2011 Status and Power: Caracol, Teotihuacan, and the Early Classic Maya World. *Research Reports in Belizean Archaeology* 8:3–18.
- 2012 Belize Red Ceramics and Their Implications for Trade and Exchange in the Eastern Maya Lowlands. *Research Reports in Belizean Archaeology* 9:3–14.
- Chase, Arlen F., Diane Z. Chase, Richard Terry, Jacob Horlacher, and Adrian S. Z. Chase
- 2015 Markets Among the Ancient Maya: The Case of Caracol, Belize. In *The Ancient Maya Marketplace: The Archaeology of Transient Space*, edited by Eleanor King, University of Arizona Press, Tucson (in press).
- Chase, Arlen F., Diane Z. Chase, John F. Weishampel, Jason B. Drake,
- Ramesh L. Shrestha, K. Clint Slatton, Jaime J. Awe, and William E. Carter 2011 Airborne LiDAR, Archaeology, and the Ancient Maya Landscape at Caracol, Belize. *Journal of Archaeological Science* 38:387–398.
- Chase, Arlen F., Diane Z. Chase, and Christine White 2001 El paisaje urbano Maya: La integración de los espacios construidos y la estructura social en Caracol, Belice. In *Reconstruyendo la Ciudad Maya: El Urbanismo en las Sociedades Antiguas*, edited by Andrés Ciudad Ruiz, María Josefa Iglesias Ponce de León, and María Del Carmen Martínez, pp. 95–122. Sociedad Espanola de Estudios Mayas (S.E.E.M), Madrid.

Chase, Arlen F., Diane Z. Chase, Elayne Zorn, and Wendy G. Teeter

2008 Textiles and the Maya Archaeological Record: Gender, Power, and

Status in Classic Period Caracol, Belize. *Ancient Mesoamerica* 19: 127–142.

Chase, Diane Z. and Arlen F. Chase

- 1998 The Architectural Context of Caches, Burials, and Other Ritual Activities for the Classic Period Maya (as Reflected at Caracol, Belize). In *Function and Meaning in Classic Maya Architecture*, edited by Stephen D. Houston, pp. 299–332. Dumbarton Oaks, Washington, DC.
- 2001 Underlying Structure in Maya Persistence: An Archaeological Perspective. In *Maya Survivalism*, edited by Ulei Hostettler and Matthew Restall, pp. 37–50. Acta Mesoamericana, Vol. 12. Verlag A. Saurwein, Markt Schwaben, Germany.
- 2003 Texts and Contexts in Classic Maya Warfare: A Brief Consideration of Epigraphy and Archaeology at Caracol, Belize. In *Ancient Mesoamerican Warfare*, edited by M. Kathryn Brown and Travis W. Stanton, pp. 171–188. AltaMira Press, Walnut Creek, CA.
- 2004 Archaeological Perspectives on Classic Maya Social Organization from Caracol, Belize. *Ancient Mesoamerica* 15:111–119.
- 2010 Rituales mezclados: Analizando comportamientos públicos y privados en el registro arqueológico de Caracol. In *El Ritual en el Mundo Maya: De lo Privado a lo Público*, edited by Andrés Ciudad Ruiz, María Josefa Iglesias Ponce de León, and Miguel Sorroche Cuerva, pp. 107–128. Publicaciones de la S.E.E.M., No. 9. Centro Peninsular en Humanidades y Ciencias Sociales-Universidad Nacional Autónoma de México, and Sociedad Española de Estudios Mayas, Madrid.
- Chase, Diane Z., Arlen F. Chase, Jaime J. Awe, John H. Walker, and John F. Weishampel
- 2011 Airborne LiDAR at Caracol, Belize, and the Interpretation of Ancient Maya Society and Landscapes. *Research Reports in Belizean Archaeology* 8:61–73.
- Claessen, Henri J. M., and Pieter van de Velde
- 1991 Introduction. In *Early State Economics*, edited by Henri Claessen and Pieter van de Velde, pp. 1–29. Transaction Publishers, New Brunswick, NJ.
- Clark, John E., and Michael Blake
 - 1994 The Power of Prestige: Competitive Generosity and the Emergence of Rank Societies in Lowland Mesoamerica. In *Factional Competition and Political Development in the New World*, edited by Elizabeth M. Brumfiel and John W. Fox, pp. 17–30. Cambridge University Press, Cambridge.

Cobos, Rafael

- 1994 Preliminary Report on the Archaeological Mollusca and Shell Ornaments of Caracol, Belize. In *Studies in the Archaeology of Caracol, Belize*, edited by Diane Z. Chase and Arlen F. Chase, pp. 139–147. Monograph 7. Pre-Columbian Art Research Institute, San Francisco, CA.
- Culbert, T. Patrick
 - 2003 The Ceramics of Tikal. In *Tikal: Dynasties, Foreigners, and Affairs of State*, edited by Jeremy A. Sabloff, pp. 47–81. School of American Research Press, Santa Fe.
- Dahlin, Bruce H.
 - 2009 Ahead of it Time? The Remarkable Early Classic Maya Economy of Chunchucmil. *Journal of Social Archaeology* 9:341–367.

Dahlin, Bruce H., Baniel Bair, Tim Beach, Matthew Moriarty, and Richard Terry

- 2010 The Dirt on Food: Ancient Feasts and Markets among the Lowland Maya. In *Interdisciplinary Approaches to Food, Culture, and Markets in Ancient Mesoamerica*, edited by John E. Staller and Michael D. Carrasco, pp. 191–232. Springer Publishers, New York.
- Dahlin, Bruce H., Timothy Beach, Sheryl Luzzadder-Beach, David R.
- Hixson, Scott R. Hutson, Aline Magnoni, Eugenia Mansell, and Daniel E. Mazeau
- 2005 Reconstructing Agricultural Self-Sufficiency at Chunchucmil, Yucatan, Mexico. *Ancient Mesoamerica* 16:229–247.

Dahlin, Bruce H., Christopher T. Jensen, Richard E. Terry, David R. Wright, and Timothy Beach

2007 In Search of an Ancient Maya Market. *Latin American Antiquity* 18:363–384.

Dalton, George

¹⁹⁷⁵ Karl Polanyi's Analysis of Long-Distance Trade and His Wider Paradigm. In Ancient Civilization and Trade, edited by Jeremy A.

Sabloff and Carl C. Lamberg-Karlovsky, pp. 63–132. University of New Mexico Press, Albuquerque.

- Feinman, Gary M., and Christopher P. Garraty
- 2010 Preindustrial Markets and Marketing: Archaeological Perspectives. *Annual Review of Anthropology* 39:167–191.
- Feinman, Gary M., and Linda M. Nicholas
- 2010 A Multiscalar Perspective on Market Exchange in the Classic Period Valley of Oaxaca. In Archaeological Approaches to Market Exchange in Ancient Societies, edited by Christopher P. Garraty and Barbara L. Stark, pp. 85–98. University Press of Colorado, Boulder. Feldman, Lawrence
 - 1978 Inside a Mexica Market. In *Mesoamerican Communication Routes* and Cultural Contacts, edited by Thomas S. Lee and Carlos Navarrete, pp. 219–222. Papers of the New World Archaeological Foundation, No. 40. Brigham Young University, Provo, UT.

Freidel, David A., and F. Kent Reilly III

- 2010 The Flesh of God: Cosmology, Food, and the Origins of Political Power in Ancient Southeastern Mesoamerica. In *Interdisciplinary Approaches to Food, Culture, and Markets in Ancient Mesoamerica,* edited by John E. Staller and Michael D. Carrasco, pp. 635–680. Springer, New York.
- Freidel, David A., and Justine Shaw
- 2000 The Lowland Maya Civilization: Historical Consciousness and Environment. In *The Way the Wind Blows: Climate, History, and Human Action*, edited by Roderick J. McIntosh, Joseph A. Tainter, and Susan Keech McIntosh, pp. 271–300. Columbia University Press, New York.

Fry, Robert E.

2003 The Peripheries of Tikal. In *Tikal: Dynasties, Foreigners, and Affairs of State*, edited by Jeremy A. Sabloff, pp. 143–170. School of American Research Press, Santa Fe.

Garraty, Christopher P.

- 2009 Evaluating the Distributional Approach to Inferring Marketplace Exchange: A Test Case from the Mexican Gulf Lowlands. *Latin American Antiquity* 20:157–174.
- 2010 Investigating Market Exchange in Ancient Societies: A Theoretical Review. In Archaeological Approaches to Market Exchange in Ancient Societies, edited by Christopher P. Garraty and Barbara L. Stark, pp. 3–32. University Press of Colorado, Boulder.

Garraty, Christopher P., and Barbara L. Stark (editors)

2010 Archaeological Approaches to Market Exchange in Ancient Societies. University Press of Colorado, Boulder.

Graham, Elizabeth

1987 Resource Diversity in Belize and Its Implications for Models of Lowland Trade. American Antiquity 54:253–267.

Hendon, Julia A.

- 2003 Feasting at Home: Community and House Solidarity among the Maya of Southeastern Mesoamerica. In *The Archaeology and Politics* of Food and Feasting in Early States and Empires, edited by Tamara L. Bray, pp. 203–233. Kluwer Academic/Plenum Publishers, New York. Hirth, Kenneth
 - 1998 The Distributional Approach: A New Way to Identify Marketplace Exchange in the Archaeological Record. *Current Anthropology* 39: 451–476.
 - 2009a Craft Production in a Central Mexican Marketplace. *Ancient Mesoamerica* 20:89–102.
 - 2009b Housework: Craft Production and Domestic Economy in Ancient Mesoamerica. Archeological Papers of the American Anthropological Association, No. 19. Wiley Company, Hoboken, NJ.
 - 2010 Finding the Mark in the Marketplace: The Organization, Development, and Archaeological Identification of Market Systems. In Archaeological Approaches to Market Exchange in Ancient Societies, edited by Christopher P. Garraty and Barbara L. Stark, pp. 227–247. University Press of Colorado, Boulder.
 - 2013 The Merchant's World: Commercial Diversity and the Economics of Interregional Exchange in Highland Mesoamerica. In *Merchants, Markets, and Exchange in the Pre-Columbian World*, edited by Kenneth G. Hirth and Joanne Pillsbury, pp. 85–112. Dumbarton Oaks, Washington, DC.

Hirth, Kenneth G., and Joanne Pillsbury

2013 Merchants, Markets, and Exchange in the Pre-Columbian World. In *Merchants, Markets, and Exchange in the Pre-Columbian World*, Kenneth G. Hirth and Joanne Pillsbury, pp. 1–22. Dumbarton Oaks, Washington, DC. Horlacher, Jacob M., and Richard E. Terry

- 2013 Geochemical Analysis of Ancient Maya Activities in Selected Plazas at Caracol, Belize. Report submitted to National Science Foundation, Unpublished manuscript on file, Department of Anthropology, University of Central Florida, Orlando.
- Hutson, Scott R., David R. Hixson, Aline Magnoni, Daniel Mazeau, and Bruce H. Dahlin

2008 Site and Community at Chunchucmil and Ancient Maya Urban Centers. *Journal of Field Archaeology* 33:19–40.

Inomata, Takeshi

2001 The Power and Ideology of Artistic Creation: Elite Craft Specialists in Classic Maya Society. *Current Anthropology* 42:321–349.

Jones, Christopher

- 1979 Tikal as a Trading Center. Paper presented at the 43rd International Congress of Americanists, Vancouver, B.C.
- 1996 Excavations in the East Plaza of Tikal, 2 vols. Tikal Report No.16. The University Museum, University of Pennsylvania, Philadelphia.Kowalewski, Stephen A.
- 2012 A Theory of the Ancient Mesoamerican Economy. *Research in Economic Anthropology* 32:187–234.

Laporte, Juan Pedro, Jesús Adanez, and Héctor E. Mejía

2008 Entre cayucos y caites: Una ruta de interacción entre el Mar Caribe y el Río Pasión. In *XXI Simposio de Investigaciones Arqueológicas en Guatemala, 2007*, edited by Juan Pedro Laporte, Bárbara Arroyo, and Héctor Mejía, pp. 744–769. Museo Nacional de Arqueologia y Etnologia, Guatemala.

LeCount, Lisa J.

- 2001 Like Water for Chocolate: Feasting and Political Ritual among the Late Classic Maya at Xunantunich, Belize. *American Anthropologist* 103:935–953.
- McAnany, Patricia A.
 - 2010 Ancestral Maya Economies in Archaeological Perspective. Cambridge University Press, New York.
- McKillop, Heather
- 2002 Salt: White Gold of the Ancient Maya. University Press of Florida, Gainesville.

Martindale Johnson, Lucas

- 2008 Tools of a Local Economy: Standardization and Function Among Small Chert Tools from Caracol, Belize. M.A. thesis, Department of Anthropology, University of Central Florida, Orlando.
- Masson, Marilyn A., and David A. Freidel
 - 2002 Ancient Maya Political Economies. AltaMira Press, Walnut Creek, CA.
 - 2012 An Argument for Classic Era Maya Market Exchange. Journal of Anthropological Archaeology 31:455–484.
 - 2013 Wide Open Spaces: A Long View of the Important of Maya Market Exchange. In *Merchants, Markets, and Exchange in the Pre-Columbian World*, edited by Kenneth G. Hirth and Joanne Pillsbury, pp. 201–228. Dumbarton Oaks, Washington, DC.

May Hau, Jacinto, R. Cohuoh Muñoz, Raymundo González Heredia, and William J. Folan

1990 *El mapa de las ruinas de Calakmul, Campeche, México.* Centro de Investigaciones Históricas y Sociales, Universidad de Campeche, Campeche

2006 Monitoring Regional Market Systems in Prehistory: Models, Methods, and Metrics. *Journal of Anthropological Archaeology* 25: 82–116.

2009 Land and Labor: Maya Terrraced Agriculture: An Investigation of the Settlement Economy and Intensive Agricultural Landscape of Caracol, Belize. DM Verlag Dr. Muller, Saarbruckan, Germany.

Moholy-Nagy, Hattula

1997 Middens, Construction Fill, and Offerings: Evidence for the Organization of Classic Period Craft Production at Tikal, Guatemala. *Journal of Field Archaeology* 24:293–313.

Pluckhahn, Thomas J.

2009 Plazas y mercados en la Mixteca Alta prehispánica. In *Bases de la Complejidad Social en Oaxaca*, edited by Nellie Robles García, pp. 277–293. Instituto Nacional de Antropología e Historia, Mexico City.

Polyani, Karl, Conrad M. Arensberg, and Harry W. Pearson (editors)

1957 Trade and Market in the Early Empires. Free Press, Glencoe.

Minc, Leah D.

Murtha, Timothy

Pope, Cynthia

1994 Preliminary Analysis of Small Chert Tools and Related Debitage at Caracol, Belize. In *Studies in the Archaeology of Caracol, Belize*, edited by Diane Z. Chase and Arlen F. Chase, pp. 148–156. Monograph No. 7. Pre-Columbian Art Research Institute, San Francisco, CA.

Rathje, William L.

- 1971 The Origin and Development of Lowland Classic Maya Civilization. *American Antiquity* 36:275–285.
- 2002 The Nouveau Elite Potlach: One Scenario for the Monumental Rise of Early Civilizations. In *Ancient Maya Political Economies*, edited by Marilyn A. Masson and David A. Freidel, pp. 31–40. AltaMira Press, Walnut Creek, CA.

Rice, Prudence M.

2009 On Classic Maya Political Economies. *Journal of Anthropological* Archaeology 27:70–84.

2009 An Alternative Order: The Dualistic Economies of the Ancient Maya. *Latin American Antiquity* 20:1–21.

Shaw, Leslie C.

- 2012 The Elusive Maya Marketplace: An Archaeological Consideration of the Evidence. *Journal of Archaeological Research* 20:117–155. Sidrys, Raymond
- 1976 Classic Maya Obsidian Trade. *American Antiquity* 41:449–464. Smith, Carol A.
- 1976 Exchange Systems and the Spatial Distribution of Elites: The Organization of Stratification in Agrarian Societies. In *Regional Analysis. Vol. 2: Social Systems*, edited by Carol A. Smith, pp. 309–374. University Press of America, Lanham, MD.

Smith, Michael E.

- 1987 Household Possessions and Wealth in Agrarian States: Implications for Archaeology. *Journal of Anthropological Archaeology* 6:297–335.
- 1999 On Hirth's "Distributional Approach." *Current Anthropology* 40: 528–530.
- 2004 The Archaeology of Ancient State Economies. *Annual Review of Anthropology* 33:73–102.

2010 Regional and Local Market Systems in Aztec Period Morelos. In *Archaeological Approaches to Market Exchange in Ancient Societies*, edited by Christopher P. Garraty and Barbara L. Stark, pp. 161–182. University Press of Colorado, Boulder.

Stanish, Charles

2010 Labor Taxes, Market Systems, and Urbanization in the Prehispanic Andes: A Comparative Perspective. In *Archaeological Approaches to Market Exchange in Ancient Societies*, edited by Christopher P. Garraty and Barbara L. Stark, pp. 185–205. University of Colorado Press, Boulder.

Stark, Barbara L., and Christopher P. Garraty

2010 Detecting Marketplace Exchange in Archaeology: A Methodological Review. In *Archaeological Approaches to Market Exchange in Ancient Societies*, edited by Christopher P. Garraty and Barbara L. Stark, pp. 33–58. University of Colorado Press, Boulder.

- Tax, Sol
 - 1953 Penny Capitalism: A Guatemalan Indian Economy. Institute of Social Anthropology, Monograph No. 16. Smithsonian Institution, Washington, DC.

Teeter, Wendy G., and Arlen F. Chase

2004 Adding Flesh to Bones: Using Zooarchaeology Research to Answer the Big-Picture Questions. Archaeofauna: International Journal of Archaeozoology 13:155–173.

Webster, David L.

1998 Warfare and Status Rivalry: Lowland Maya and Polynesian Comparisons. In *Archaic States*, edited by Gary M. Feinman and Joyce Marcus, pp. 311–351. School of American Research, Santa Fe, NM.

West, Georgia

2002 Ceramic Exchange in the Late Classic and Postclassic Maya Lowlands: A Diachronic Approach. In Ancient Maya Political Economies, edited by Marilyn A. Masson and David A. Freidel, pp. 140–196. AltaMira Press, Walnut Creek, CA.

White, Christine D., and Henry P. Schwartz

1989 Ancient Maya Diet: As Inferred from Isotopic and Chemical Analysis of Human Bone. *Journal of Archaeological Science* 16:451–474.

Scarborough, Vernon L., and Fred Valdez Jr.